

Ming Ying Cho

Manager, Senior Planer

《YEARS OF EXPERIENCE》

19

《EDUCATION》

- M.S. Urban Planning, National Cheng Kung University
- B.S. Urban Planning, Feng Chia University

《PROFESSIONAL DATA》

- Urban Planning Engineer (No.007249)
- Urban and Region Planning
- Urban-Plan Map Remodeling
- Land Development Planning

《PROFESSIONAL EXPERIENCE》

- 2017-Present Manager, THI Consultants Inc.
- 2015-2017 Senior Planner, THI Consultants Inc.
- 2011-2015 Planer, THI Consultants Inc.
- 2009-2011 Planer, Zhisheng National Land Technology Consultants Co.
- 2007-2009 Planer, Chief-Soon Development Consultants Co.
- 2005-2006 Project Manager, Jun-Chao Engineering Consultants Co.
- 2004-2005 Supervisor, Dong-Tai Engineering Consultants Co.
- 2002-2004 Contract Employee, Urban Planning Section, Public
- Works Bureau of Taichung City Government
- 2001-2002 Contract Employee, Urban Planning Section, Public
- Works Bureau of Kinmen County Government
- 1998-2001 Planer, Ziyang Engineering Consultants Co.

《REPRESENTATIVE PROJECT EXPERIENCE》

A.Transportation Planning

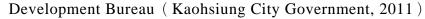
The Plan and Design of Traffic Transshipment Hub in Kaohsiung Metro Living Circle within 30 Minutes (Transportation Bureau of



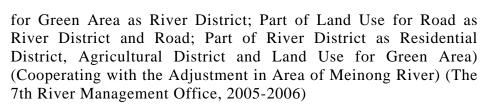
Kaohsiung City Government, 2010)

B.Urban Planning and Development

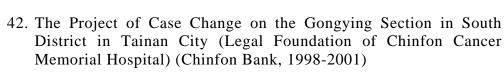
- 1. Urban Planning and Development
- The Construction Project Consultant of the Aerotropolis Line of Taoyuan Mass Rapid Transit System and the Technical Service of Construction Supervision (The Office of Rapid Teansit Systems, Taoyuan City Government, 2017)
- 3. The Commissioned Service of the Base Area Changing of Hotel Reconstruction in the Earthquake Disaster in the Nansing Section NO.206, Guiren District, Tainan City (Ji Li Bao investment co., 2016)
- 4. The Commissioned Service of the overall review for Pingtung County Public Facilities Land in Urban Planning Area, Urban and Rural Development Branch, Construction and Planning Agency (Ministry of the Interior, 2015)
- 5. The Planning Project of the overall review for Chiayi City Public Facilities Land in Urban Planning Area (Chiayi City Government, 2015)
- 6. The Project of Detail Plan Planning and Development for Kinmen Special district (Whampoa Village and Xikou Village) (Kinmen County Government, 2015)
- 7. The Project of Detail Plan Planning and Development for Kinmen Special district (Whampoa Village and Xikou Village) (Kinmen County Government, 2014)
- 8. The Commissioned Service of Evaluation, Planning and Changing in Urban Planning for Kinmen Special district (The Building Area of Minnan Culture in An Qi, Jinning Township) (Kinmen County Government, 2014)
- 9. The Project of Detail Plan Planning and Development for Kinmen Special district (Panshan Village, Jinning Township) (Kinmen County Government, 2014)
- 10. The Commissioned Service of the Public Interest in the Land Acquisition of the Agricultural Region on the Jiu Fan Pond, Two Sides of the High Way and the East Side of the Veterans General Hospital in Kaohsiung, Land Development Office Administration Bureau, Kaohsiung City Government, 2013)
- 11. The Project of Rezoning for the East Region of Dapingding (Part of Agricultural Region as the Fragmentary Industrial Area) (Falan Machinery Co., 2012)
- 12. The Project of the Urban Renewal Investment Strategy of Kaohsiung Gangshan Train Station and the Development of Gangshan Living Circle (Urban Development Bureau, Kaohsiung City Government, 2012-2013)
- 13. The Project of Kaohsiung City Regional Planning, Urban



- 14. The Consultant Service of the Feasibility Study for Kaohsiung Rapid Transit System Extension Line for Gangshan to Lujhu Construction and Land development (Kaohsiung Rapid Transit, 2011)
- 15. The Project of Rezoning for Magong City (The 3rd Overall Review) (Penghu County Government, 2009-2011)
- 16. The Project of Urban Planning Map Remaking and Rezoning (The 3rd Overall Review) for Hukou and Old Hukou Region (Hukou Township Office, Hsinchu County, 2009-2011)
- 17. The Project of Rezoning for Fangliau and Shuidiliao (The 3rd Overall Review) (Fangliau Township Administration, Pingtung County, 2009-2011)
- 18. The Project of Rezoning for Linbian Township (Operating Linbian Drainage Engineering) (Pingtung County Government, 2009-2011)
- 19. The Project of Rezoning for Sinshih Township (The 3rd Overall Review) (Sinshih Township Office, Tainan County, 2007-2009)
- 20. The Project of Rezoning for Lioujia Township (The 4th Overall Review) (Lioujia Township Office, Tainan County, 2007-2009)
- 21. The Project of Rezoning for Anding Township (The Fourth Overall Review) (Anding Township Office, Tainan County, 2007-2009)
- 22. The Project of Land Use Change for School Land on Chang Jung Christian University (Chang Jung Christian University, 2007-2009)
- 23. The Plan and Design of the 1st Phase of the Development and the Construction for the Longci Integrated Waste Treatment Center (2007-2009)
- 24. The Project of Rezoning for XInying Township (Land Use for Agency No.6 as Residential District (For Army Communication, Electronics and Information School Using), Land Use For Parking, Land Use for Agency (For Tainan County Government Using), Land Use for Park, Land Use for Road; Land Use for Park No.10 as Residential District) and Detail Plan Development (Tainan County Government, 2007-2009)
- 25. The Project of Urban Planning for Wunsian Region in Rende District (Part of Category B Industrial District Applying for Setting of Exhibition Hall, 2007-2009)
- 26. The Planning Project of Changing Land Use for the Land No.742-2 of Gangziqian Section in Sinshih Industrial District (2007-2009)
- 27. The Project of Rezoning for Kaohsiung Taiwan Cement Co.(Taiwan Cement Co., 2006)
- 28. The Research of Rezoning for the East and North Sides of Residential District of Land use for elementary School in Mailiau Urban Planning (2005-2006)
- 29. The Project of Rezoning for Meinong District (Part of Residential District, Commercial District, Agricultural District, and Land Use



- 30. The Project of Rezoning for Xianxi Township (The 2nd Overall Review) (Xianxi Township Office, Changhua County, 2005-2006)
- 31. The Project of Broadening Urban Planning for Hsinchu City (The Coastal Areas of Tourcian River) (Hsinchu City Government, 2004-2005)
- 32. The Project of Broadening Urban Planning and Rezoning for Zhubei City (Doulun District) (Hsinchu County Government, 2004-2005)
- 33. The Project of the 1st overall review for broadening the Master Plan of Chiayi County and the Merger of the Master Plan of Chiayi County and broadening the Master Plan of Chiayi County Government, 2004-2005)
- 34. The Project of Rezoning for Taichung City (Part of Agricultural District as Land Use for Road; Part of Land Use for Road for Agricultural District) (Cooperating with the Adjustment in the Route of Sec.3, Xitun Rd.) (Taichung City Government, 2005-2004)
- 35. The Project of Rezoning for Taichung City (The Plan of Land Use for Stadium No.1) (Taichung City Government, 2005-2004)
- 36. The Project of development and Rezoning for Taichung City (The 2nd Phase Development District of Central Taiwan Science Park-Taichung Base) and Detail Plan (Taichung City Government, 2005-2004)
- 37. The Project of Industrial District Developmental Strategy in Kinmen Special District and Detail Plan Development (Kinmen County Government, 2001-2002)
- 38. The Project of Rezoning for Kinmen Special District (Part of the Category A Protection District and Land Use for Agency as Land Use for Landfill) (Kinmen County Government, 2001-2002)
- 39. The Project of Rezoning for Kinmen Special District (Part of Agricultural District as Land Use for Agency (Facility Use for Prevention and Control of Animal and Plant)) (Kinmen County Government, 2001-2002)
- 40. The Project of Rezoning for Kinmen Special District (Part of Distinct Landscape District and Land Use for Agency as Land Use for Agency(Use for the Kinmen Center of People of the Mainland China Area, National Police Agency, Ministry of the Interior) and part of Land Use for Agency as Distinct Landscape District) (Kinmen County Government, 2001-2002)
- 41. The Project of Rezoning for Kinmen Special District (The 1st Overall Review) (Kinmen County Government, 2001-2002)



- 43. The Project of Master Plan Change for Tainan City (Part of Land Use for Harbor as Commercial District, Land Use for Road, Land Use for Parking and Land Use for Green Area) and Detail Plan Development (1998-2001)
- 44. The Project of the Application for Tainan Spinning Industrial District No.2 Changing to Commercial District (TAINAN SPINNING CO., LTD., 1998-2001)
- 45. The Project of Detail Plan Change for No.2 District in Tainan City and Cooperating with Master Plan Change(Part of Commercial District and Land Use for Road as Historic Preservation District, Part of Commercial District as Land Use for Plaza) (Tainan City Government, 1998-2001)
- 46. The Project of Master Plan Change for Tainan City (The 4th Overall Review) (Tainan City Government, 1998-2001)
- 47. The Project of Overall Review for the Published Implementation of Detail Plan in Tainan City (Regulations on Land Use Control) (Tainan City Government, 1998-2001)
- 48. The Project of Master Plan Change for Part of Land Use for School (No.43 and No.44) as Education and Culture District (Use for Tzu Chi Elementary School and Tzu Chi Junior High School) (Tainan City Government, 1998-2001)

《TECHNICAL WRITING》

1. Ming Ying Cho (2007), The examination of floor area ratio in residential district in terms of the service level of public facilities—An example of Hu-Wei-Liao readjustment area in Tainan City. Department of Urban Planning, National Cheng Kung University.